

COMPANY PROFILE

" WHERE LOCATION MEETS INTELLIGENCE"





CONTENTS

- About us
- Our Services
- Contacts

About us

Over 10 Years Of GIS Expertise

With extensive experience in geospatial technology, we deliver reliable and impactful solutions for projects of all sizes, from local initiatives to large-scale international ventures.

Skilled And Passionate Team

Our team of GIS experts, software developers, and data scientists are dedicated to crafting innovative, tailored solutions that meet your unique needs. We stay at the forefront of geospatial advancements to ensure you receive cutting-edge services.





We leverage our skills with seasoned experts in the following fields:

- Environmental Impact Assessment (EIA) and Audit
- Environmental flow Assessment (EFA)
- Carbon Validation, Verification and Monitoring
- Geographical Information Systems (GIS)
- Project Monitoring and Evaluation (M&E)
- · Social and Environmental Research
- Intergraded Watershed Management
- Project Planning and Management
- · Drone (UAV) Technology
- · Remote Sensing
- · Climate Change
- Carbon Trading
- Web mapping
- Related expert/specify

Spatialsese Solutions accepts experienced experts with master's degreeand more than 5 years' experience



Unlock the boundless potential of location-based data with Spatial Sense Solutions: Your pioneering partner in Geographic Information System (GIS) technology.

Our Services

Our services bring your vision to life through cutting-edge geospatial solutions, transforming data into actionable insights. Whether it's custom software, advanced mapping, or field research support, we tailor every solution to meet your unique needs, ensuring seamless integration and impactful results."




GIS Data Collection And Analysis

We utilize advanced technologies like remote sensing, GPS, and geospatial analytics to collect. process, and analyze data with unparalleled precision. Our data collection services help organizations make informed decisions based on real-time, accurate geospatial information.

- · Remote Sensing
- Geospatial Analytics
- · Real-Time Data Collection







Custom GIS Software Development

Need a bespoke GIS solution that perfectlyaligns with your business needs? Our talented software developers will create custom GIS applications tailored to your specific requirements. Whether you need desktop, web-based, or mobile GIS applications, we've got you covered.

- Desktop, Web, and Mobile GIS Solutions
- Custom Application Development
- Full Integration with Existing Systems



GIS Mapping And Visualization

Uncover hidden patterns and insights in your data with our visually stunning and interactive GIS mapping solutions. From thematic maps to complex data visualizations, we provide the tools you need to see your data in a whole new light.

- Thematic Mapping
- Interactive Data Visualizations
- · 3D and 2D GIS Mapping







We help you organize and manage large volumes of geospatial data, ensuring easy access and seamless. integration into your existing systems. Our spatial database management services enable efficient data storage, retrieval, and analysis.


- Spatial Data Organization
- · Database Optimization
- Seamless System Integration



GIS And Remote Sensing Applications Consulting

Our seasoned experts offer invaluable guidance to maximize the power of GIS and remote sensing applications. From strategic implementation to enhancing existing systems, we provide comprehensive consulting services to help you achieve your goals.

- GIS Strategy and Implementation
- Remote Sensing Applications System
- · Enhancement and Optimization







Field Support In Research

Our geospatial expertise extends to field support for research projects. With boots on the ground, we provide real-time guidance and data collection, ensuring the integrity and success of your research endeavors.


Field Data Collection Research Support Services Real-Time Project Guidance.



Editorial Support Services

Enhance the credibility of your work with our editorial finesse. We ensure that your GIS- related documents and reports uphold the highest standards of accuracy and clarity, providing a discerning eye for detail.

- Report Writing and Editing Document
- Document Review and Accuracy
- High-Quality Publication Standards







Research And Capacity Building

We streamline research projects with our project management and evaluation expertise. From project design to execution, we ensure seamless operations and insightful evaluations to measure success.


- Project Management and Evaluation Capacity
- Capacity Building and Training
- Research Project Streamlining



Environmental Impact Assessment (EIA) And Audit

Navigating the complexities of environmental impact assessments (EIA) and audits is our specialty. We bring a comprehensive understanding of GIS to evaluate environmental impacts and provide actionable recommendations.

- Environmental Impact Assessment
- · Environmental Auditing Services
- · GIS-Based Environmental Solutions







We offer world-class services in validation, verification, and monitoring of carbon projects registered under Gold Standards, Verra Carbon Standards, and others. Our expertise also includes technical advisory for developing and planning carbon projects with a focus on nature-based and technology-based solutions. We use premier tools and methodologies to identify commercially viable carbon projects across different markets.

- Carbon Project Validation and Verification
- Technical Advisory on Carbon Projects
- Market Analysis for Carbon Trading

For more Information

- +255 764 163 636
- info@spatialsensesolutions.co.tz
- spatialsensesolutions
- ff spatialsensesolutions
- in spatialsensesolutions
- www.spatialsensesolutions.co.tz

